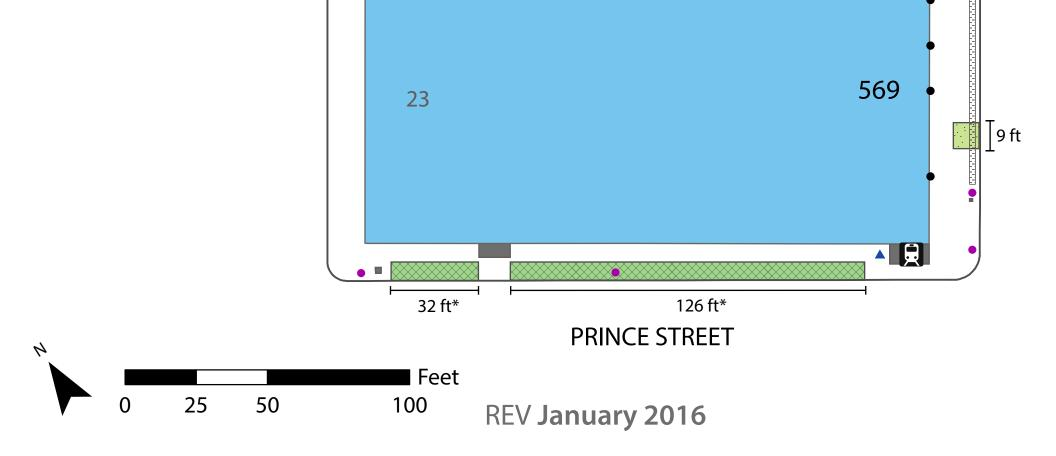
Curb Vending Regulation Map: Block 512

HOUSTON STREET 178 ft MAP KEY **Curb Vending Zones** 599 Food Carts Only* 7502 All Vendors* Η **District Map** 597 **BID Building** 7503 511 **Block Number** 595 16 Lot Number 14 **Building Address** 600 Curb Line 593 15 **Building Entrance** Pole **Bicycle Rack** 591 15 Structure ----Ventilation Grate **Bus Stop** 589 17 Subway Station **MERCER STREET** *Restriction: Vending is prohibited on Prince and Spring Streets betw. 512 Broadway and Mercer Streets on Saturday and Sundays from 9am to 7501 583 7pm. Does not apply to veterans with special licenses. 579 20

BROADWAY

577

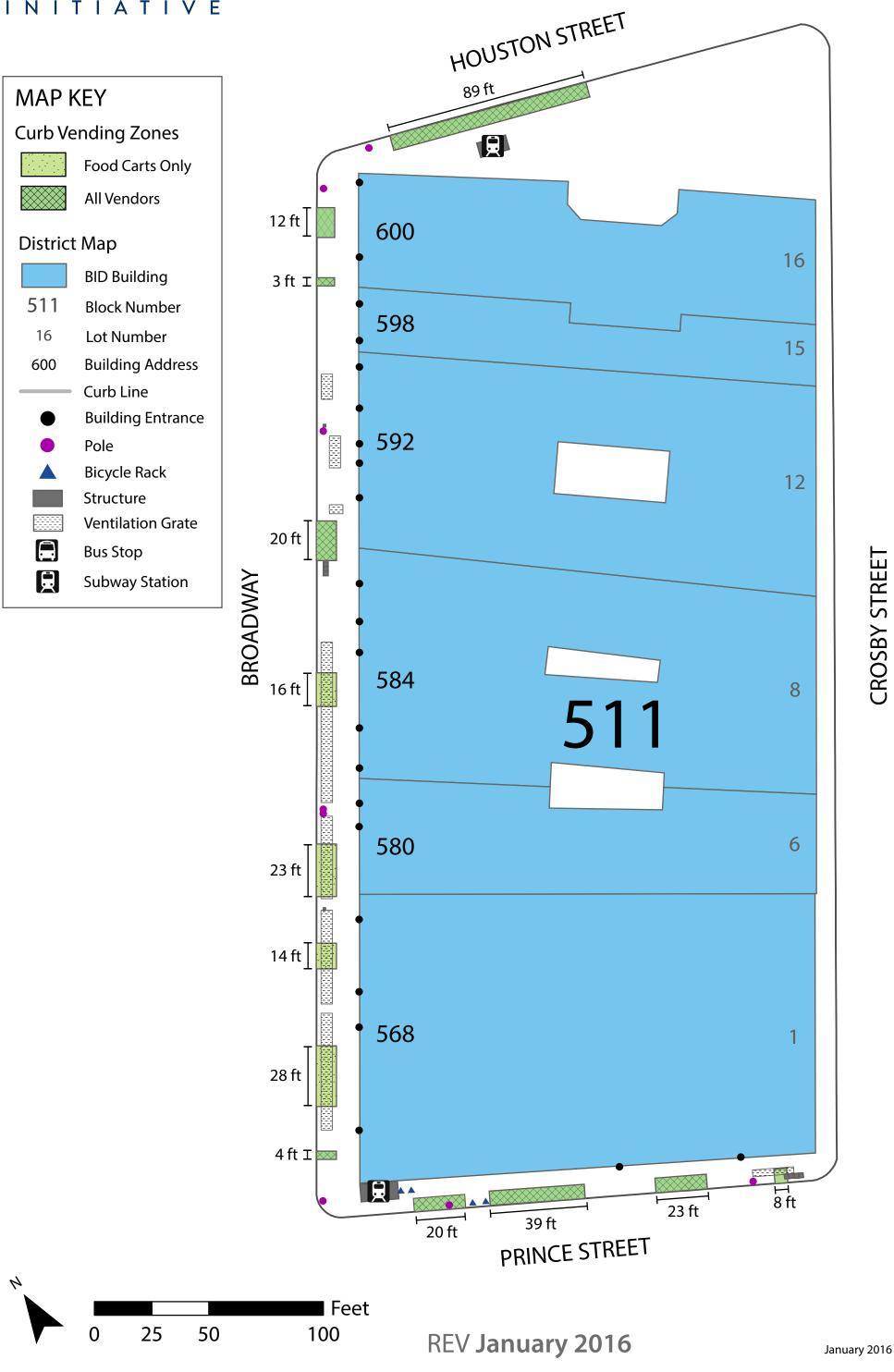


22

JADWAY ΙΝΙΤΙΑΤΙΥΕ

Curb Vending Regulation Map: Block 511

CROSBY STREET

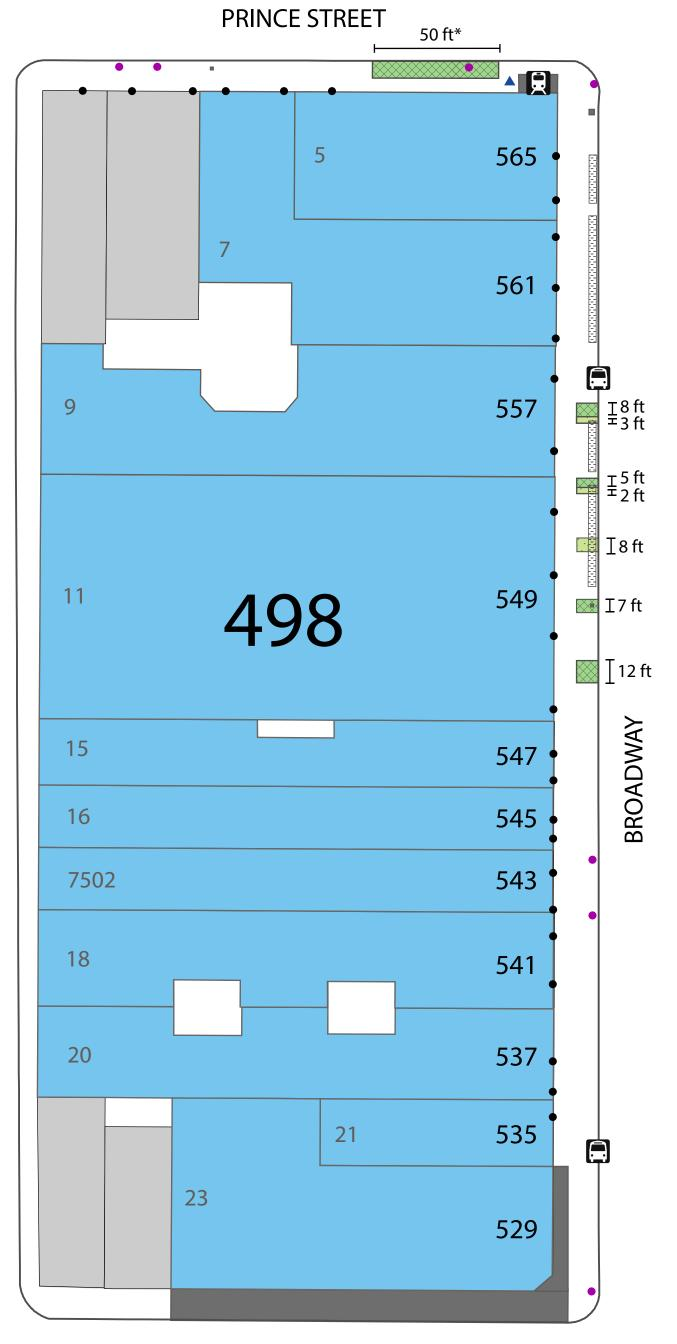


Curb Vending Regulation Map: Block 498

MAP KEY **Curb Vending Zones** Food Carts Only* All Vendors* **District Map BID Building** 511 **Block Number** 16 Lot Number **Building Address** 600 Curb Line **Building Entrance** Pole **Bicycle Rack** Structure Ventilation Grate _____ **Bus Stop** R **Subway Station**

*Restriction: Vending is prohibited on Prince and Spring Streets betw. Broadway and Mercer Streets on Saturday and Sundays from 9am to 7pm. Does not apply to veterans with special licenses.

MERCER STREET



SPRING STREET



Curb Vending Regulation Map: Block 497

PRINCE STREET 45 ft 88 ft MAP KEY **Curb Vending Zones** Food Carts Only 7 ft 👖 🚺 18 **All Vendors** 560 **District Map** 7 ft 🛛 🛄 **BID Building** 511 **Block Number** 16 Lot Number 558 **Building Address** 600 15 Curb Line **Building Entrance** Pole 552 **Bicycle Rack** 6 ft 👖 🚺 Structure 12 -----Ventilation Grate 2 ft I ៉ **Bus Stop Subway Station** 550 11 BROADWAY 497 546 9

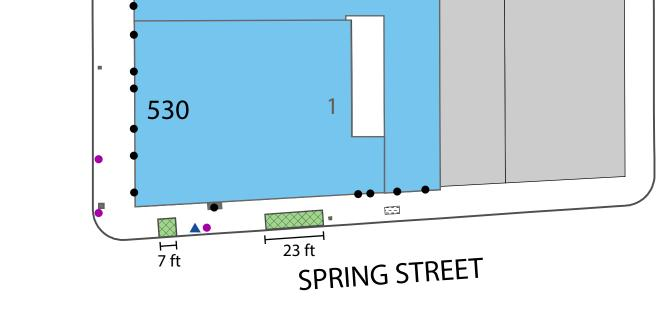
542

540

536

CROSBY STREET

6



4

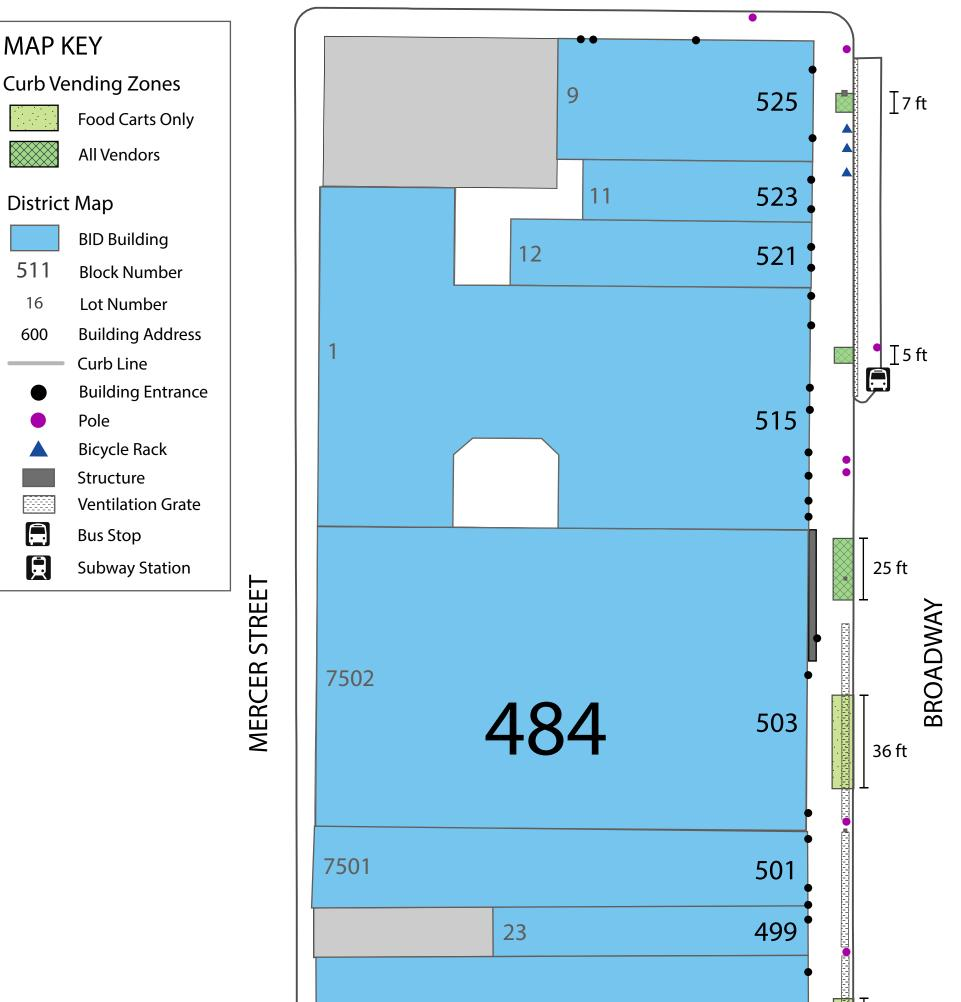
7

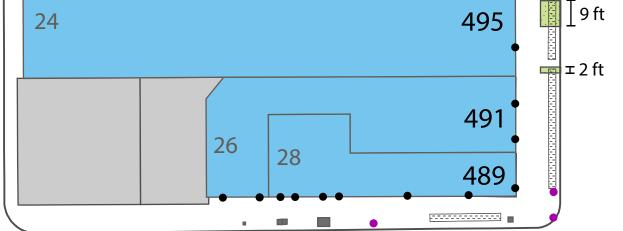


17 ft

Curb Vending Regulation Map: Block 484

SPRING STREET





BROOME STREET

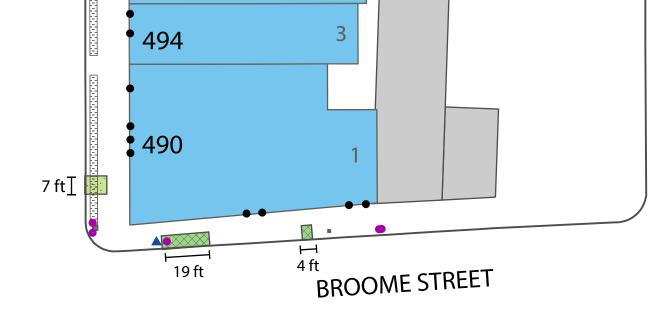




Curb Vending Regulation Map: Block 483


SPRING STREET 15 ft 105 ft MAP KEY 3 ft I **Curb Vending Zones** 17 524 Food Carts Only **All Vendors District Map** 520 15 **BID Building** 511 **Block Number** 13 16 Lot Number 518 14 **Building Address** 600 Curb Line **Building Entrance** 514 Pole **Bicycle Rack** Structure 8 ft] 512 7502 Ventilation Grate **Bus Stop** BROADWAY 510 10 **Subway Station** 7502 508 506 8 4 ft <u>T</u> 2 ft ^T 7 483 504 18 ft 5 498 6 ft] 4 496

CROSBY STREET





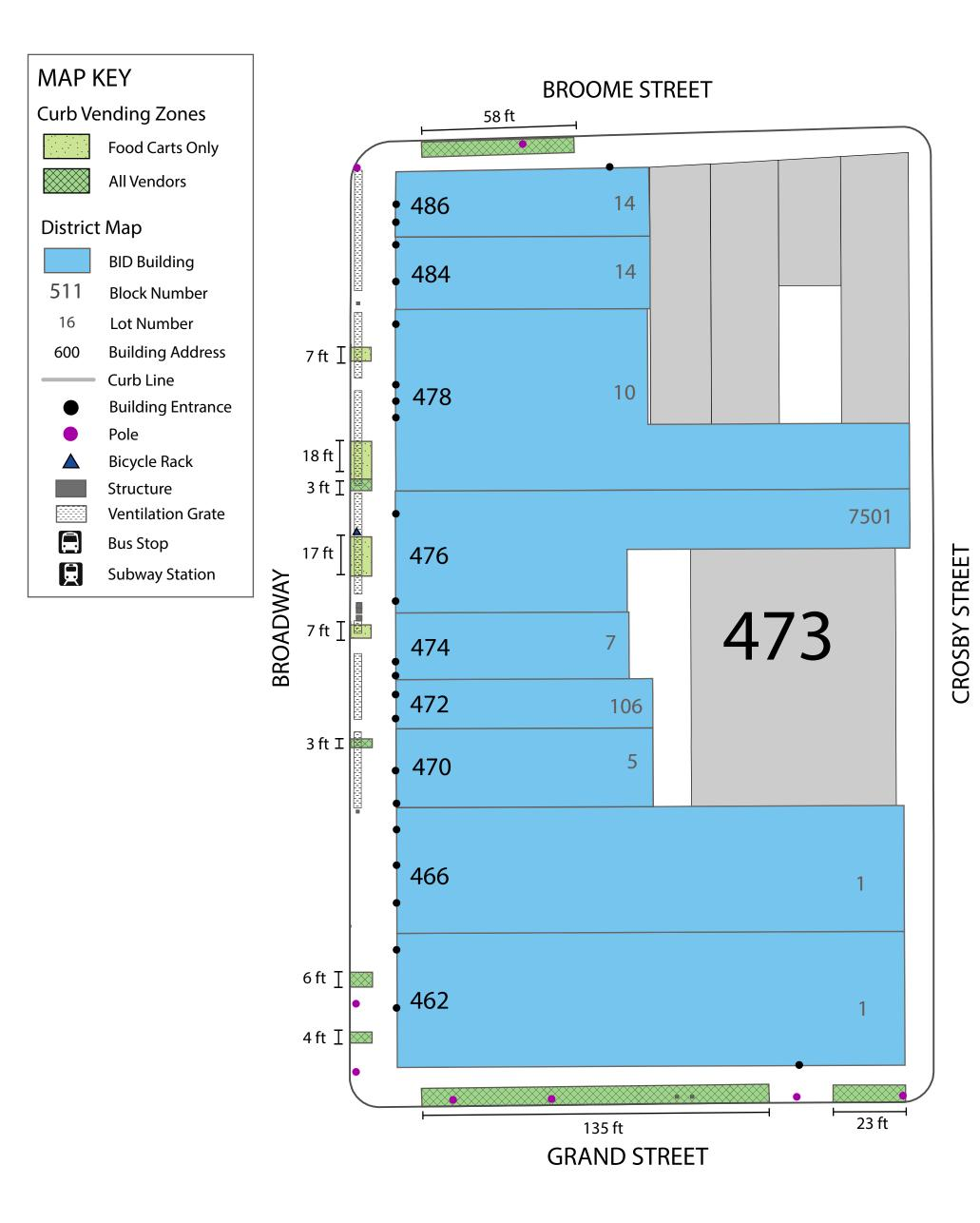
Curb Vending Regulation Map: Block 474



GRAND STREET

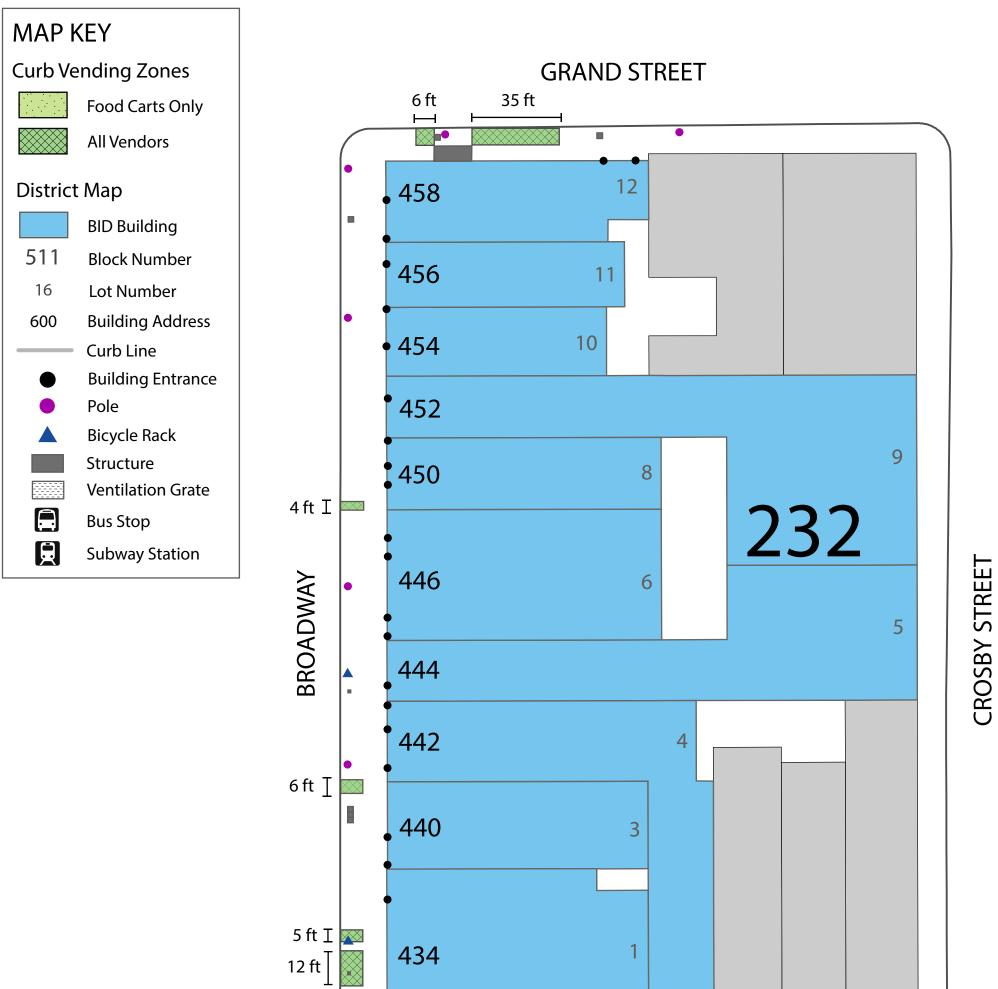


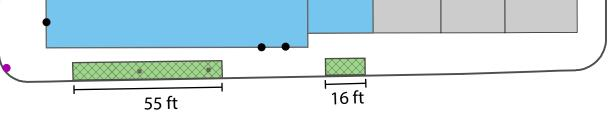
Curb Vending Regulation Map: Block 473





Curb Vending Regulation Map: Block 232





HOWARD STREET



REV January 2016

MAP KEY

District Map

511

16

600

R

Curb Vending Zones

Food Carts Only

All Vendors

BID Building

Lot Number

Curb Line

Bicycle Rack

Structure

Bus Stop

Pole

Block Number

Building Address

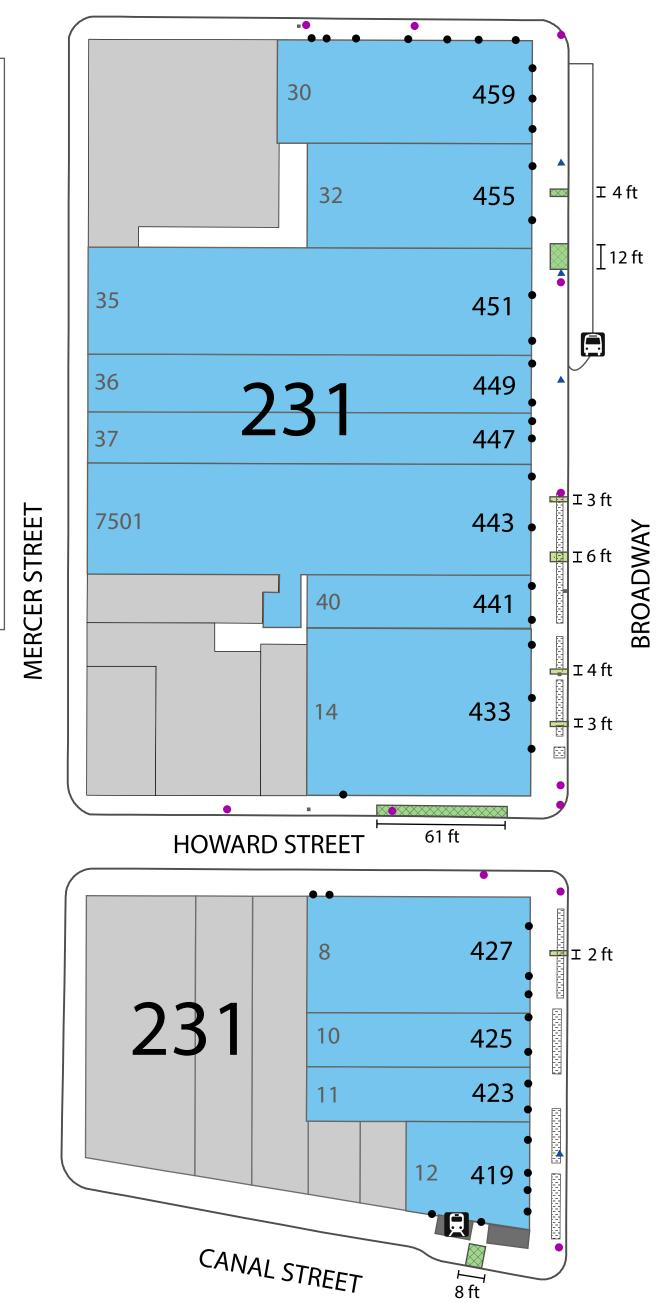
Building Entrance

Ventilation Grate

Subway Station

Curb Vending Regulation Map: Block 231

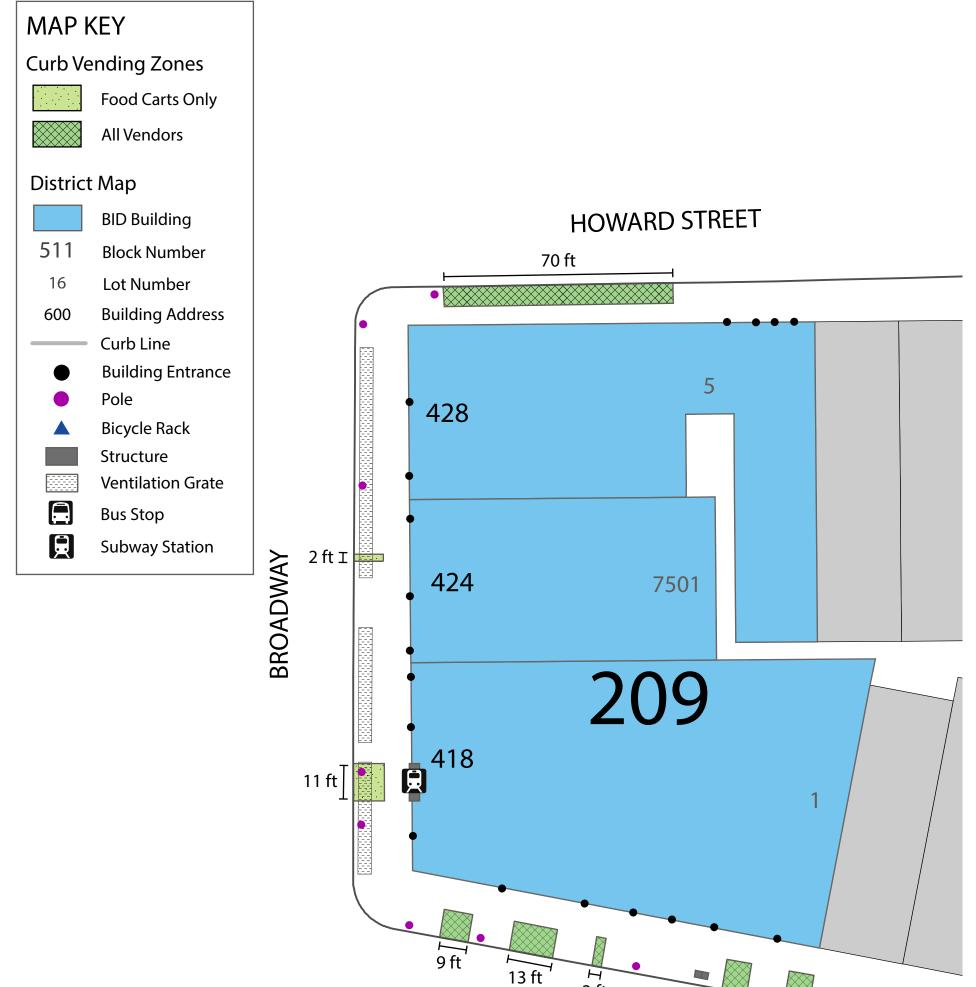
GRAND STREET



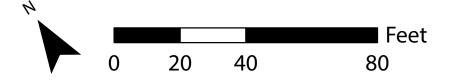




Curb Vending Regulation Map: Block 209







REV January 2016